Grades 1-3 Geography Standards

 2015 Curriculum Framework Condensed format created by SOLpass

ESSENTIAL UNDERSTANDINGS

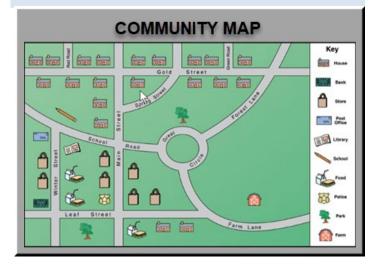
Symbols and **cardinal directions** are used to determine where objects and places are located on maps and globes.

The **United States** and **Virginia** can be identified by their **shapes** on maps and globes.

The locations of the **capital cities** of **Washington**, **D.C.**, and **Richmond**, **Virginia**, are identified by specific **symbols**.

Maps can be used to locate land and water features.

Maps and globes help people study the Earth.



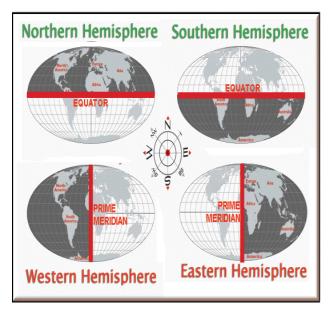
Symbols to identify on a map

- Land
- Water
- Cities
- Roads
- Terms to know
- map: A drawing that shows what places look like from above and where they are located
- globe: A round model of the Earth
- symbol: A picture or thing that stands for something else
- continent: A large body of land on Earth
- cardinal directions: The terms north, east, south, and west (cardinal directions) are used to determine location on simple maps.
- title: The name of a map or what kind it is

STANDARD 1.5 & 2.6 – Maps and Locations

- map legend: A list of shapes and symbols used on a map and an explanation of what each one stands for
- compass rose: A symbol that shows direction (north, east, south, and west) on a map
- land: The solid surface of Earth
- equator: An imaginary line around the middle of Earth that divides it into the Northern and Southern Hemispheres
- Prime Meridian: An imaginary line that divides
 Earth into the Eastern and Western Hemispheres
- hemisphere: Half of a sphere (globe); created by the Prime Meridian or the equator

The **four hemispheres**



- Northern
- Southern
- Eastern
- Western



The seven continents

- North America
- South America
- Europe
- Asia
- Africa
- Australia
- Antarctica



The five oceans

- Arctic Ocean,
- Atlantic Ocean
- Indian Ocean
- Pacific Ocean
- Southern Ocean



Selected **rivers**, **mountain ranges**, and **lakes** in the United States

- James River,
- Mississippi River,
- Rio Grande,
- Appalachian Mountains,
- Rocky Mountains,
- the Great Lakes

Virginia and **the United States** may be located by their physical **shapes** on maps and globes.



Students should know where the United States is located...



on the globe



and on a world map



The capital cities of **Washington**, **D.C.**, and **Richmond**, **Virginia**, may be located by using **symbols** on a United States map.

STANDARD 3.6 - Major Geographic Features

ESSENTIAL UNDERSTANDINGS

The continents of Africa, Asia, Europe, North America, and South America have unique geographic features.

Africa



- Nile River: The longest river in the world
- Atlas Mountains:
 Separate the coastlines
 of the Mediterranean
 Sea and the Atlantic
 Ocean from the Sahara
 Desert
- Sahara Desert: The largest hot desert in the world

Asia



- **Huang He** River: Flows through much of China
- Himalaya
 Mountains: Home to
 some of highest peaks

on Earth

• Gobi Desert: Asia's largest desert

Europe



- Mediterranean
 Sea: An intercontinental
 sea situated between
 Europe to the north,
 Africa to the south, and
 Asia to the east
- Alps Mountains:

The largest mountain system in Europe

 Italian Peninsula: A boot-shaped peninsula in southern Europe extending into the Mediterranean Sea

North America



- Mississippi River: One of the longest rivers in North America
- **Rio Grande**: Marks part of the **boundary** between Mexico and the United States
- Rocky Mountains: Located in western North
 America and extend from Canada to New Mexico
- Appalachian Mountains: Located in eastern North America and extend from Canada to Alabama
- Great Lakes: A series of interconnected freshwater
 lakes located in northeastern North America

South America

Amazon River: The second longest river in the



world

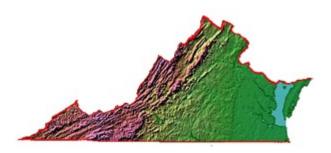
- Andes Mountains: The longest continental mountain range in the world
- Amazon rainforest: The largest tropical rainforest in the world; includes many types of plants and animals

STANDARD 1.6 - Virginia's Location Affects How We Live

ESSENTIAL UNDERSTANDINGS

Virginia is located on the **southeastern coast** of the United States.

Landforms of Virginia include hills, mountains, valleys, and the coastal plain.



Virginia has **four distinct seasons** that include **spring, summer, fall,** and **winter**.

Landforms affect where people build houses and communities.

Location, climate, and **physical surroundings** affect the way people in Virginia meet their **basic wants.**

Terms to know

- climate: The kinds of weather an area has over a long period of time
- physical surroundings: Land and bodies of water present in a given location
- season: Any one of the four phases of the year (spring, summer, fall, or winter)
- **location**: The place where a particular point or object exists on the surface of Earth
- landform: A shape or feature of Earth's surface

The **climate** of Virginia is **mild**.